# HxMap

Unified high-performance multisensor workflow







# **HxMap** – Fastest, most intuitive postprocessing workflow for airborne sensors

The increased need for up-to-date geospatial information requires a new approach to data processing: rapid updates over large areas in the shortest possible time. HxMap, the high-performance workflow for airborne sensors, offers a fast, intuitive and efficient post-processing platform that allows you to generate all airborne data products within one single interface.

### Combined data acquisition & processing

To reach highest efficiency, post-processing has been tightly integrated with data acquisition. HxMap can be enabled for individual sensor types. For flexible production, scalable and application-specific software modules are bundled with the matching hardware. RealWorld is designed for large area airborne imaging projects, whilst RealTerrain provides a complete solution for large area LiDAR mapping and RealCity supports you with your smart city and 3D city modelling applications.



#### ■ SAVING YOU TIME & COSTS

Manage your data in just one intuitive user interface to produce any airborne data product and don't waste time transferring data or training staff between software.

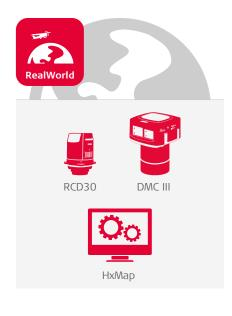
#### UNPRECEDENTED DATA THROUGHPUT

Take advantage of the industry's fastest data throughput and process any amount of data more efficiently in one single post-processing software.

#### **■ EASILY ADAPTABLE TO YOUR NEEDS**

Create a personal post-processing workflow with this flexible and modular platform that can be customised to your specific application needs by adding software licenses only when you need them.

### HxMap bundles by application







## Standard workflow modules RealTerrain ■ = Standard □ = Optional CityMapper RCD30 SPL100 **Sensor Type** RCD30 Oblique DMC III Enabler Enabler, Workflow Manager, Projection Engine Provider Ingest, Raw QC Core Image APM, AT, Infocloud, Ortho Generator Core LiDAR AutoCalibration, Point Cloud Registration, Color Encoding, Data Metrics **3D Modeller Basic** City Modeller, Texture Mapper, 3D Editor

# How does HxMap work?

3D Modeller Advanced

Building Finder, 3D Mesh

SDK

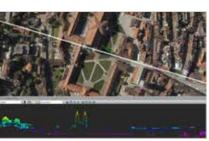
Developer's Kit

Starting from data download, raw QC to basic data management, HxMap intuitively guides you through the processing steps based on the input data. HxMap offers embedded aerial triangulation and a solution for large oblique projects, country-wide orthophoto projects, or small and large area LiDAR projects and corridor mapping alike.

The HxMap product generator creates the SmartBase, allowing all data products to be generated by the push of a button: referenced images, orthophotos, info clouds, intensity and colourised point clouds and in the near future large orthophoto mosaics.



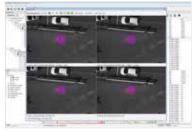
Workflow Manager



LiDAR Module



Raw QC



Aerial Triangulation



Ingest



3D Modeller Building Generation

Revolutionising the world of measurement and survey for nearly 200 years, Leica Geosystems creates complete solutions for professionals across the planet. Known for premium products and innovative solution development, professionals in a diverse mix of industries, such as surveying and engineering, safety and security, building and construction, and power and plant, trust Leica Geosystems to capture, analyse and present smart geospatial data. With the highest-quality instruments, sophisticated software and trusted services, Leica Geosystems delivers value every day to those shaping the future of our world.

Leica Geosystems is part of Hexagon (Nasdaq Stockholm: HEXA B; hexagon.com), a leading global provider of information technologies that drive quality and productivity improvements across geospatial and industrial enterprise applications.



Illustrations, descriptions and technical data are not binding. All rights reserved. Printed in Switzerland – Copyright Leica Geosystems AG, Heerbrugg, Switzerland, 2017. 855358en – 02.17



**Leica RealCity** Airborne reality capture



**Leica CityMapper** More information, smarter decisions



**Leica SPL100** Highest efficiency over large areas



**Leica DMC III** Breaking new ground. Always.

#### Leica Geosystems AG

leica-geosystems.com











